## **CITY OF MARLBOROUGH MEETING POSTING**

۰. . .

Meeting Name: Traffic Commission

Date: September 26th, 2017

Time: <u>10:00 am</u>\_\_\_\_\_

Location: 1st Floor City Hall - Committee Meeting Room

Agenda Items to be addressed:

1) MINUTES OF LAST MEETING

- a) Review draft from 8-29-17
- 2) NEW BUSINESS
  - a) Issues on Hayden Street and Water Street
  - b) Speeding Concerns and Crosswalk Request on Framingham Road
  - c) Crosswalk Request for intersection of Wellington Street & Church Street
  - d) Traffic Regulations at the 1LT Charles W. Whitcomb School
  - e) Request for Stop Sign at Stow Road and Beaman Lane (Additional Information/Clarification)

#### 3) OLD BUSINESS

- a) Traffic Commission Rules and Regulations update
- b) Request for Stop Signs on Weed and Florence
- c) Intersection of Ash Street & Hudson Street Failure to stop at Stop Sign
- d) Unattended trailers parking in public way
- e) Brook Street Review of No Parking Regulations

THE LISTING OF TOPICS THAT THE CHAIR REASONABLY ANTICIPATES WILL BE DISCUSSED AT THE MEETING IS NOT INTENDED AS A GUARANTEE OF THE TOPICS THAT WILL HAVE BEEN DISCUSSED. NOT ALL TOPICS LISTED MAY IN FACT BE DISCUSSED, AND OTHER TOPICS NOT LISTED MAY ALSO BE BROUGHT UP FOR DISCUSSION TO THE EXTENT PERMITTED BY LAW.

RECEIVED CITY CLEAK'S OFFICE CITY OF A VALEOROUGH

2017 SEP 22 A 943

August 29, 2017



1

## CITY OF MARLBOROUGH OFFICE OF TRAFFIC COMMISSION 140 MAIN STREET MARLBOROUGH, MASSACHUSETTS 017

# DRAFT

## **Traffic Commission Minutes**

The Regular Meeting of the Traffic Commission was held on Tuesday, August 29th, 2017 at 10:00 am in the City Council Committee Room, City Hall. Members present: Chairman - Police Chief David Giorgi, DPW Commissioner John Ghiloni, Fire Chief Kevin Breen and City Clerk Lisa Thomas Also present: City Engineer Tom DiPersio, Assistant City Engineer Tim Collins and City Councilor Ed Clancy, and City Councilor Katie Robey. Minutes taken by: Karen Lambert, MPD Records Clerk.

## <u>1- Minutes</u>

The minutes of the Traffic Commission meeting of Tuesday, July 25th, 2017.

MOTION was made, seconded, duly VOTED: TO APPROVE – Accept and Place on File

## 2 - New Business

#### 2a) Intersection of Ash Street & Hudson Street – Failure to stop at Stop Sign

Chief Giorgi received three emails on this issue after the recent rollover here, one from a resident of the area, one from Officer LeDuc and one from Councilor Irish. He also tried to run an accident history prior to the meeting, however, was having trouble running the report. The Chief advised that he did go out to check the intersection himself. The recent roller involved a car coming out of the hospital and the other coming from Hudson Street and going through the intersection without stopping. All three emails mentioned vehicles not stopping at the stop sign, even while officers were there investigating the accident. A request was made for lighted or blinking stop signs.

Tim Collins said this four-way stop might not actually meet the required warrants. The requirements for a four-way stop include a volume of 300 cars per hour over an eight-

\* . 3 · · ·

hour period on the major street, with 200 cars per hour on the cross street. He also noted that a four-way stop should have Advance Warning Signs in place. Engineering can review current signage and make recommendations.

2

MOTION was made, seconded, duly VOTED to REFER to ENGINEERING to review signage and advise at next meeting.

## Motion was made by Chief Giorgi to take Agenda Items out of order as Councilor Robey was in attendance for a specific issue. All in Favor.

## 2c) 25 MPH Speed Limits Authorization.

Chief Giorgi realized that this issue was already addressed at a prior meeting. He passed out a copy of a section of the minutes from the 3/2/17 Traffic Commission meeting which summarized the discussion. Chief Giorgi has already spoken to Nick Milano on this issue. The Traffic Commission had advised that they would prefer to see a street by street change, as needed, rather than a citywide change in the speed limit. Tim Collins passed out a list of streets that have a Thickly Settled Zone, all of which remain at 30 mph.

Lisa Thomas advised that the last action taken on this issue was February 2017. She will communicate this to Nick.

MOTION was made, seconded, duly VOTED to REFER to Lisa Thomas to communicate with Nick Milano on the latest action.

#### 2b) Crosswalk locations language and Stop Sign language

Chief Giorgi said that he had received an email from Officer Larose about a pedestrian accident on Cook Lane at Nolan Way. Tim Collins reviewed the existing signage and crosswalks along the entire length of Cook Lane and all along Farm Road and the connecting roads and found many crosswalks and 2 stop signs were not properly regulated. He put together language to add what was missing from the existing regulations. This will now make everything up to date. Mr. Collins will forward an electronic copy to Lisa Thomas for advertisement.

MOTION was made, seconded, duly VOTED to REFER to Lisa Thomas to advertise the amended regulations.

#### 2d) Request to move portable electronic speed sign on Framingham Rd.

The group determined that this type of request does not need to come before the Traffic Commission and can be handled by the Police Department, as needed.

Chief Giorgi passed out two Summary Reports generated by the new portable electronic speed signs, one for 481 Elm Street and one for 94 Framingham Road. He wanted the Traffic Commission to be aware of this new tool and the type of information we now have available. The report shows such things as speed limit, average speed traveled, volume of cars per day, volume of cars during the during the entire duration, maximum speed and a breakdown of timeframe and vehicles that slowed upon seeing the sign. All

members were impressed with the feedback provided by these new signs. Chief Giorgi also advised that they cost approximately \$4,500 each and are battery powered. Officer Larose of the CEMLAC Accident Reconstruction Team saw these signs used in Auburn and researched more about them and presented them to the Chief.

MOTION was made, seconded, duly VOTED to ACCEPT and PLACE ON FILE.

## 2e) Request for Stop Sign at Stow Road and Beaman Lane

This request was made per a phone call from a local resident. Tim Collins asked if we knew why the resident was asking for a Stop Sign here. He explained that stop signs are not to be used to slow traffic. It is an ineffective use of a stop sign. Tom DiPersio said he also spoke to the resident and he thinks it may actually be more of a site distance issue due to bushes in front of a fence. Tim Collins advised that bushes fall under the same requirements as a fence under our City Ordinance. The bushes cannot be higher than 3 feet and must be 15 feet back from the sidewalk. If this is the case, it is an issue that can be forwarded to Pam Wilderman, the Code Enforcement Officer for the City.

MOTION was made, seconded, duly VOTED to REFER to Chief Giorg. to call the resident and discuss the issue. If any further action is needed by the Traffic Commission he will advise.

## 2f) Unattended trailers parking in public way

Tim Collins asked to discuss the need to regulate unattended trailers being parked in the public way along with the No Parking Regulation for Maple Street, as a trailer is currently causing problems.

Commissioner Ghiloni also mentioned a boat parked on Maple Street between Shawmut and Essex that has been there for three months. This particular issue is also a safety issue as the trailer is on a slight incline and on concrete blocks. Mr. Collins passed out a copy of a regulation from the City of Manhattan Beach, as an example. It prohibits parking of nonmotorized vehicles (i.e. one that can't be moved under its own power) on a public way. It states that "Public Streets are not intended for long-term vehicle storage – they are intended for vehicular travel and temporary parking." The vehicles in question are all registered vehicles parked on the road.

Chief Giorgi mentioned another boat issue on Maple Street. He went out and talked to the resident in person and the boat was moved. Apparently, there was a tree limb that was preventing the resident from backing onto the property. Councilor Clancy also mentioned a camper that is parked on Chandler Street. There is a hose and electrical hookup and it looks like someone is sleeping here at times also. Pam Wilderman has also had issues with landscaping trailers parked in the street over the weekend. Code Enforcement used a "blight" ordinance to deal with this issue at the time. It may be that a new City Ordinance is needed.

MOTION was made, seconded, duly VOTED to REFER to ENGINEERING for further review.

Tim Collins advised that there are currently signs on Brook Street that do not conform to the regulation. He passed out two GIS diagrams of the area, one showing the number of parking spaces available on each side of the street and one showing the areas indicated as No Parking and a copy of the current No Parking Regulation from June 7, 1982.

He found that there is room for 14 parking spaces on the left side of the street and 16 spaces on the right side of the street. It is a narrow road and it makes sense to restrict parking on one side. He advised that the Traffic Commission would need to repeal the existing regulation and create a new one. All were in agreement.

MOTION was made, seconded, duly VOTED to REFER to ENGINEERING for the proper language to repeal the existing regulation and create a new one which would restrict parking on the left side.

## Lisa Thomas asked for a suspension of rules to introduce an item not on the Agenda.

Lisa Thomas passed out a page from the Special Permit for McDonalds. Item #13 pertains to the Traffic Commission. It states, "Applicant, its successors and/or assigns shall be responsible for providing, installing and maintaining all signage or marking required by the Marlborough Traffic Commission. Such signage or markings shall meet the standards of the Manual on Uniform Traffic Control Devices".

The Special Permit was approved last night at the City Council Meeting.

MOTION was made, seconded, duly VOTED to ACCEPT and PLACE ON FILE.

#### 3-Old Business

#### 3a) Traffic Commission rules and regulations update.

Lisa Thomas said that finally, after 10 years, the Traffic Commission Rules and Regulation Manual is almost complete and up to date. General Code has recodified all the outstanding amendments and forwarded them to the Police Department. Karen Lambert is in the process of reviewing them to make sure that everything was added as requested and will have this completed for the next meeting.

MOTION was made, seconded, duly VOTED to TABLE.

## 3b) Request for stop signs on Weed St. at Florence St.

Commissioner Ghiloni advised that this issue is still pending and needs to stay on the agenda.

MOTION was made, seconded, duly VOTED to TABLE.

#### 3c) Elm Street @ Bigelow St. intersection concerns.

As discussed, Engineering has added pavement markings to indicate a narrower opening at this intersection. The attempt is to make it a standard "T Intersection". The Traffic

• ...

• . . . .

Commission has received feedback that the opening is too narrow and that it will be difficult to maneuver the turn. Tim Collins said that it is deceiving because the center line has already been repainted based on the wider opening. It would be changed once the new roadway opening was marked. The opening would be 28 feet wide, which is the same width as all other new subdivision streets in the City.

Councilor Clancy mentioned that he likes the rumble strip at Kings Grant. He finds that it works and causes people to slow down and widen the turn. There is another one at Miles Standish and Simpson Road. It was also noted that they do not cause problems for plows because the grooves go down below the pavement, not above.

After much discussion, the Traffic Commission has decided to change the pavement markings to reflect the narrower opening. Any reconstruction of the roadway would depend on when and if funds become available.

MOTION was made, seconded, duly VOTED to REFER to ENGINEERING for design and implementation of the changes to remediate the intersection concerns.

## 3d) Parking Issue Shawmut and Maple (Update)

As discussed previously, there are sight distance issues with vehicles parking on Maple Street between Shawmut Ave. and Essex Street and Bridge Street and Maple Terrace Engineering is proposing a "No Standing, Stopping or Parking" in this area. Tim Collins passed out a GIS diagram with the proposed area indicated and the corresponding language for the regulation.

MOTION was made, seconded, duly VOTED to REFER to Lisa Thomas for advertisement.

That there being no further business of the Traffic Commission held on this date, the meeting adjourned at 11:03 am.

Respectfully submitted,

Karen L. Lambert Records Clerk Marlborough Police Department

## List of documents and other exhibits used at the meeting:

-Meeting Agenda for Tuesday, August 29, 2017. (Including City of Marlborough Meeting Posting).

-Draft of Traffic Commission Minutes from July 25, 2017.

-Email from Karen Boule (City Council Secretary) to Chief Giorgi, dated 7/27/17, re: Call from Stacie Reynolds – Accident @ Ash and Hudson Streets at stop signs.

-Email from Officer LeDuc to Chief Giorgi, dated 8/4/17, re: Hudson and Ash.

-Email from Tim Collins to Chief Giorgi, dated 7/31/17, re: Crosswalk Locations language and STOP sign language.

-Email from Nick Milano to Chief Giorgi, dated 8/1/17, re: 25 MPH Speed Limits Authorization.

-Email from Councilor Doucette to Chief Giorgi, dated 8/14/17, re: Items for next traffic meeting.

-Email from Carrie Lizotte to Chief Giorgi, dated 8/15/17, re: Phone call from John Burch and request for Stop Sign on Stow Rd. @ Beaman Lane.

-Email from Tim Collins to Chief Giorgi, dated 8/16/17, re: Parking trailers in roadway.

-Email from Tim Collins to Chief Giorgi, dated 8/23/17, re: Brook Street, review of No Parking Regulations.

#### **Additional Handouts:**

-No Stopping, Standing or Parking – Maple Street, GIS Diagram & regulation language.

-Email from Councilor Irish to Chief Giorgi, dated 7/28/17, re: Stop signs Ash St. / Hudson St.

-Extended Speed Summary Report form 481 Elm Street, WB

-Extended Speed Summary Report for 94 Framingham Road, EB

-Copy of pages 2 and 3 from minutes of 3/2/17 Traffic Commission Meeting with New Business Item 2c) City Council acceptance of Section 17C of Chapter 90 highlighted.

-2 GIS diagrams of Brook Street with Parking Surveys indicated on each, one with no parking areas and copy of corresponding City Council Order, the second with # of parking spaces available on each side.

-Detached Trailer and Oversized Vehicle Regulations for City of Manhattan Beach.

-Page from Special Permit for McDonalds, with #13 highlighted – pertains to Traffic Commission.

From: Sent: To: Subject: Samantha Clark <sam.eileen97@gmail.com> Thursday, September 7, 2017 7:08 PM David Giorgi Water Street

#### Hi there,

My name is Samantha Clark. I have lived at 58 Water Street in Marlborough for almost 2 years now and since Ward park has been redone I have noticed an increasing number of issues on Hayden and both ends of Water Street, even my dead end side. For starters, we have a very small "dead end" sign above our street sign that no one bothers to read. There have been too many instances where people have come driving down our tiny little road going extremely fast and had to slam on their brakes because they almost hit the wall at the end of the street, never mind the amount of people who turn around on our road. This is a huge concern to me as I live with my disabled mother. Another issue we have is people leaving the park go way too fast, and have almost been hit pulling out of my street. The last concern I have is the fact that people do not read the multiple DO NOT ENTER signs on the 1 way part of Hayden, and I have personally witnessed this plenty of times. Someone recently made their own signs and hung then up to warn people this road is in fact a dead end and it actually stopped people from turning down our road, but the city took them down today. I am asking as a citizen of this city and someone who is incredibly concerned for their neighborhoods well being to please do something to fix this issue before something bad happens. Thank you in advance and I hope to see these issues resolved soon.

From:Carrie LizotteSent:Friday, September 8, 2017 4:07 PMTo:David GiorgiSubject:FW: Speeding Zone Framingham Road

Please see my response to Nick ...

-----Original Message-----From: Carrie Lizotte Sent: Friday, September 08, 2017 4:06 PM To: Nicholas Milano Subject: FW: Speeding Zone Framingham Road

Nick,

We received a message from her roughly the same time she posted on FB...I forwarded it to the Chief to see about directed patrols in the area...

\* . . 4

Thanks.

Carrie

-----Original Message-----From: Natalie Dellecese [mailto:natalie.dellecese@gmail.com] Sent: Friday, September 08, 2017 3:40 PM To: Carrie Lizotte Subject: Re: Speeding Zone Framingham Road

Carrie,

Thank you so much for getting back to me so quickly. I asked the town about requesting a crosswalk too in this area too for bus stops/lack of sidewalk access on one side.

Have a great weekend!

Natalie Dellecese

> On Sep 8, 2017, at 15:22, Carrie Lizotte <clizotte@marlborough-ma.gov> wrote:

> Hi, >

> I've sent this email to the Chief for request of directed patrols is this area...

>

>

> Sincerely,

>

> Carrie

>

> ----- Original Message-----

> From: Natalie Dellecese [mailto:natalie.dellecese@gmail.com]

> Sent: Friday, September 08, 2017 2:23 PM

> To: Carrie Lizotte

٤

> Subject: Speeding Zone Framingham Road

>

> Hi Carrie,

>

> Quick question, and please feel free to forward if you are not the right person to ask.

>

> We live off of Allis Road, a neighborhood that is off of Framingham Road in between 85 and Walker road.

>

> We have noticed that the city has put up speeding signs that flash, which is wonderful! We have been really excited about that, but we are noticing that there are still a large amount of people who blow through Framingham Road like a speedway. Neighborhoods and homes on both sides are full of young children, and we are concerned by the lack of compliance with the speed limit.

>

> Is there any way patrollers can monitor or we can he added to a list of places to monitor for frequent speeding?

> My brother in law is a police officer and advised us to reach out to chief of police's office. If there is another place to reach out please let me know.

>

> Thank you in advance for your help!

>

> Natalie Dellecese

\* 2 7

From:David GiorgiSent:Wednesday, September 20, 2017 2:20 PMTo:Karen LambertSubject:Fwd: Request for crosswalk to be added in Church Street neighborhood

Can you add this to the Traffic Commission file in the Z file.. I'm in training

Sent from my iPhone

Begin forwarded message:

From: Sarah May Douglas <<u>sarahmaydouglas@gmail.com</u>> Date: September 20, 2017 at 12:48:43 PM EDT To: <u>dgiorgi@marlborough-ma.gov</u> Subject: Request for crosswalk to be added in Church Street neighborhood

Dear Police Chief Giorgi,

I am writing to you today to request the addition of a crosswalk at the intersection of Wellington and Church streets. There is no sidewalk on the eastern side of Church St in this area, and several middle school children must cross from the Wellington St side to the Harvard St side to walk to their bus stop at the corner of Church & Edinboro streets.

Especially as Church Street is now a popular "cut-through" due to the ongoing construction on East Main Street, it seems especially important that our children have a location for safe passage across this intersection.

1

I would be happy to meet with you to explain the situation more fully. Thank you for your time and consideration.

Kind regards,

Sarah Douglas 20 Midland St 508-887-6343 2c

From: Sent: To: Cc: Subject: Timothy Collins Wednesday, September 20, 2017 3:10 PM David Giorgi Karen Lambert Traffic Commission agenda item

For Discussion: Traffic Regulations at the 1LT Charles W. Whitcomb School

Timothy F. Collins Assistant City Engineer tcollins@marlborough-ma.gov office: (508) 624-6910 Ext 33203 cell: (774) 463-9023

#### 08/31/17

#### Dear Chief Giorgi,

Thanks so much for taking the time to consider our request for stop signs on Stow Road and Beaman Lane at the intersection of these two streets. The concern I have is the speed of travel of vehicles on Stow road going both North and South bound and the limited visibility that they have of the Beaman lane intersection coming from either direction.

I have included some pictures below that I hope help illustrate the point but basically, my concern is that as vehicles travel in either direction from Chestnut Street on the north side to Concord road on the south side there are no areas of reduced speed or intersections with stop signs. Beaman Lane also has areas of very limited visibility, especially around where it abuts the Marlborough Country Club. In practice this means that by the time drivers have reached the intersection from any direction they can, and often have, increased their speed and come to this largely blind intersection traveling too fast.

Approaching from the north on Stow, there is a retaining wall that obscures the view of the intersection and from the south there is a large heavily wooded area that obscures views of Beaman. Drivers on Beaman Lane turning onto Stow Road would also be safer if they had to stop before proceeding through the intersection.

With respect to the attached photos, the overhead view is tagged with the approximate locations of the views demonstrated in the first person views 1-5 for reference.

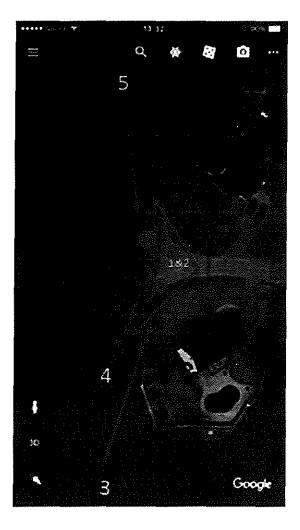
Although I know that the city is responsible for making the overall area and system of streets safe, my personal concern is that I happen to live at 331 Stow road, on the corner of Stow and Beaman and see daily the speed with which folks go through this intersection. I have a three-year-old daughter and our neighbors on the other side of Beaman have a similarly aged son. All along Stow Road and Beaman Lane there are children and at one location just south of the intersection one family has taken to putting up their own signage asking drivers to slow down.

My hope is that an "all-stop" intersection in the middle of Stow Road would make the whole street, as well as my own intersection, safer to drive.

Thanks so much for your consideration.

Best,

John, Katie, and Hope Broach 331 Stow Road Marlborough, MA



Yellow numbers indicate approximate locations from which accompanying photos were taken


• •

Red arrows indicate problematic site lines

Stop signs indicate requested locations to control speed at intersection




1. On Beaman Lane looking south, cars travelling north on Stow Rd. not visible until they are almost in the intersection.




2. On Beaman Lane looking north, similarly limited visibility of cars driving south on Stow Road

Please note on this photo, my land is to the right and we have dramatically cut back the brush visible on the right side of the picture in order to make our property as free from obstructions as possible. However, visibility challenges still exist on the other side of the road.




• u .

3. Travelling north on Stow road toward Beaman



4. Slightly further north on Stow and within 50 yards of the intersection, cars on Beaman lane still hidden by trees

• 19



ī

5. On Stow Road looking south, very limited visibility of the intersection due to retaining walls and a curve in the road.

- 1 L

From: Sent:	David Giorgi Thursday, September 21, 2017 7:32 PM
То:	Karen Lambert
Subject:	Fwd: Traffic Commission meeting
Attachments:	Brook Street No Stopping, Standing or Parking language.docx; ATT00001.htm

We spoke about this last meeting..

Sent from my iPhone

Begin forwarded message:

From: Timothy Collins <<u>tcollins@marlborough-ma.gov</u>> Date: September 21, 2017 at 3:17:23 PM EDT To: David Giorgi <<u>dgiorgi@marlborough-ma.gov</u>> Subject: Traffic Commission meeting

The attached regulation change is in proper from for a vote at Tuesday's Traffic Commission meeting.

Timothy F. Collins Assistant City Engineer tcollins@marlborough-ma.gov office: (508) 624-6910 Ext 33203 cell: (774) 463-9023 3e-1

#### **REPEAL THE FOLLOWING**

• ... ..

§ 586-53. Schedule IX: No Stopping, Standing or Parking Anytime

No person shall stop, stand or park a vehicle upon the following streets or highways or parts thereof:

Name of Street	Side	Location
Brook Street	West	beginning at a point 132 feet south of the southerly side of Valley Street, southerly for a distance of 30 feet.

#### ADD THE FOLLOWING

§ 586-53. Schedule IX: No Stopping, Standing or Parking Anytime

No person shall stop, stand or park a vehicle upon the following streets or highways or parts thereof:

Name of Street	Side	Location
Brook Street	West	Entire length

• . ~ .